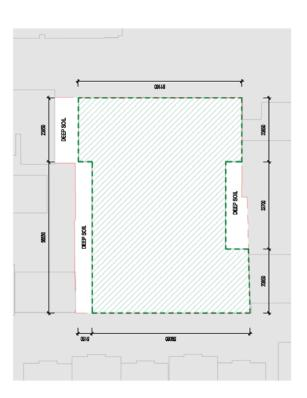
## **ATTACHMENT A**

**ENVELOPE PLANS AND ELEVATIONS 485-521 HARRIS STREET, ULTIMO** 







Upper Basement Level

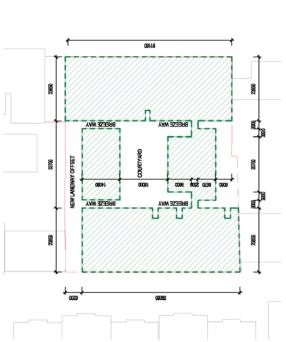
Lower Basement Level



		+	09119	<del></del>	_4
2000	DEEP SOIL				19862
9650		DEEP SOIL		DEEP SOIL	32700
	_				D990Z
		0519	08009		










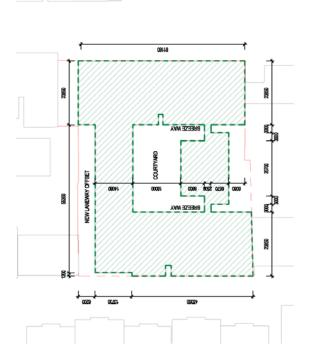
<u>_</u>	MIATTOO3				
	3	DRIVEN			21150
	BREEZE WAY		AWN SZSSEN		3000
MY		COURTYARD		5	20700
NEW LANEW	YAW EXERSE	008	<u> </u>		***
					22660
	IEW LAVEWAY	FOOTIANTH	ANN AZCISSIO	NAM SEZZE WAY  BASEZZE WAY  FOOTBALL  H  TO DESCRIPTION  H  TO DESCRIP	HINTHOON HINTON

Ground Level





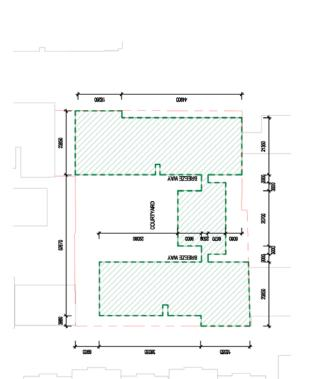




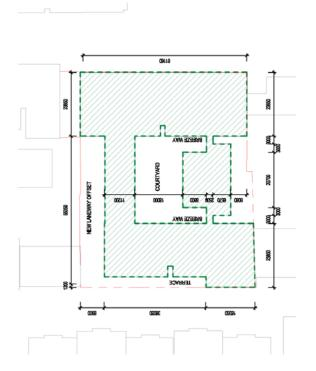
1	1		09118		1 7
2960					2862
			///JT// <sub>x</sub>	WW =3233968	
	Þ		COURTYARD		20700
05859	NEW LANEWAY OFFSET	CECOPS	00081	088 605 029 0800	*   
	Q				2860
<u>8</u> ‡					4
	0029	06261		09009	→





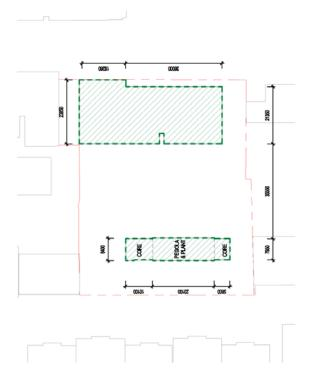


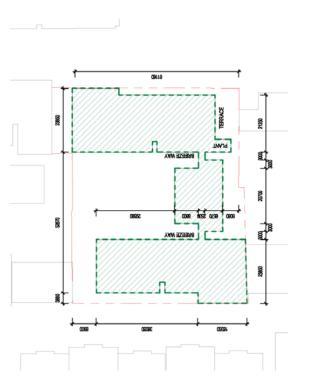






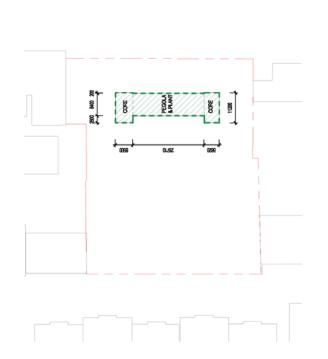


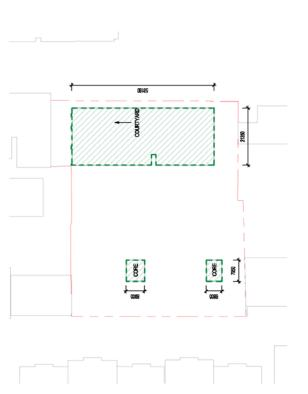







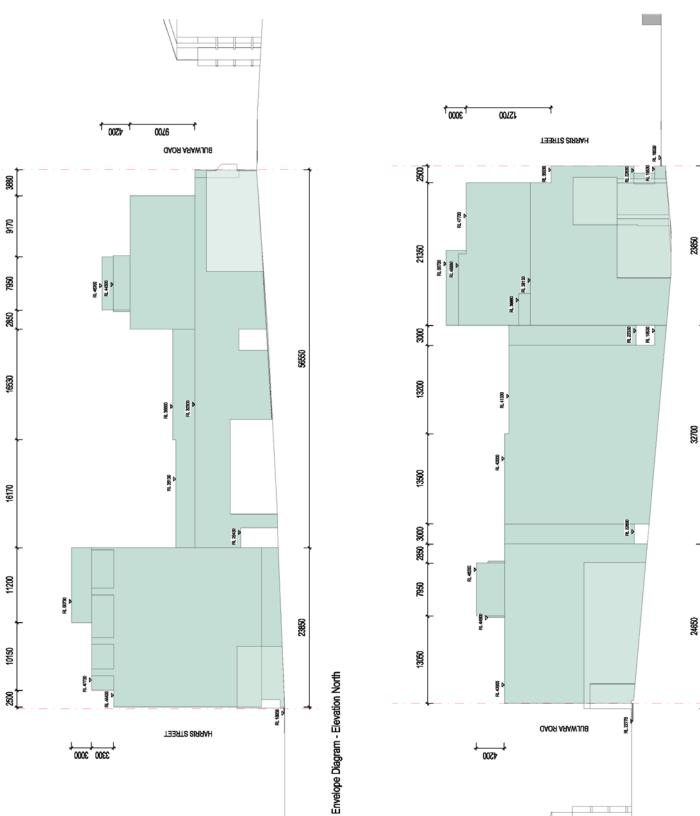






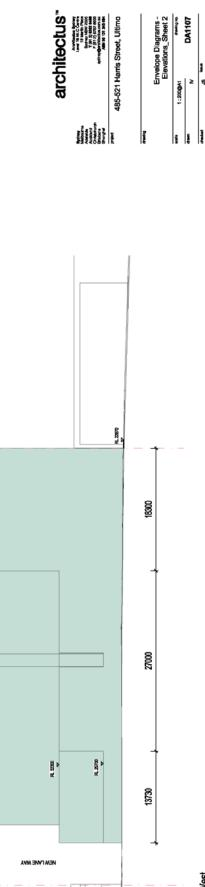




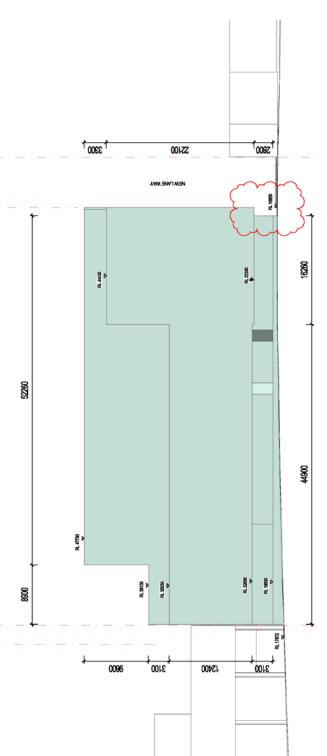


Envelope Diagram - Elevation South

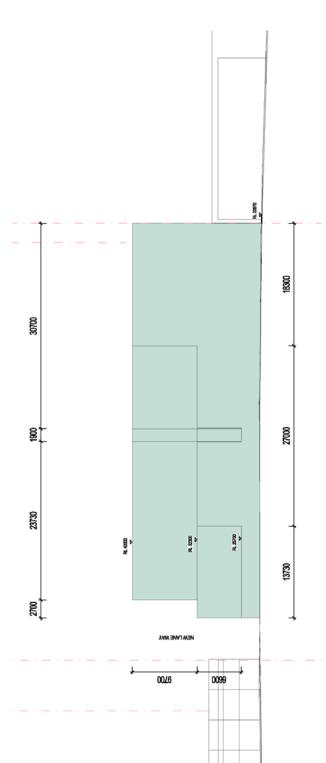




DA1107



Envelope Diagram - Elevation East



Envelope Diagram - Elevation West